Nevada On Call BLM Medical Director: 775-800-6134



# **Medical Incident Report**

FOR ALL MEDICAL EMERGENCIES: IDENTIFY ON SCENE IC. BY NAME AND POSITION AND ANNOUNCE \*MEDICAL EMERGENCY\* TO INITIATE RESPONSE FROM DISPATCH.

	Use items 1 through 8 to communicate situation to dispatch										
1. CONTACT DISPATCH: Ex: "Dispatch, Div. Alpha. Stand-by for Emergency Traffic"											
2. INCIDENT	2. INCIDENT STATUS: Provide incident summary (including number of patients) and command structure. Ex: "Dispatch, I have a Red priority patient, unconscious, struck by a falling tree. Requesting air ambulance to Forest Road at (Lat./Long.). This will be the Trout Meadow Medical, IC is TFLD Jones. EMT Smith is providing medical care.										
		RED / PRIORITY 1 Life or limb threatening injury or illness  Evacuation need is IMMEDIATE  Ex: Unconscious, difficulty breathing, bleeding severely, 2 °-3" burns more than 4 palm sizes, heat stroke, disoriented.									
1	nergency / Transport Priority	-	Evacuati	/ PRIORITY 2 Seriou on may be DELAYEI icant trauma, unable	Difnecessary		an 1-3 palm size:	s.			
		•	Non-eme	PRIORITY 3 Minor in ergency transport ns, strains, minor heat							
1	Injury or Illness & nism of Injury										Brief Summary of Injury or Illness (Ex: Unconscious, Struck by Falling Tree)
Transp	ort Request										Air Ambulance / Short Haul/Hoist / Ground Ambulance / Other
Patie	nt Location										Descriptive Location & Lat/Long (WGS 84)
Incid	lent Name										Geographic Name + "Medical" (Ex: Trout Meadow Medical)
On-Scene Inc	cident Commander										Name of on-scene IC of incident within an Incident (Ex:TFLD Jones)
Pat	ient Care										Name of Care Provider (Ex: EMT Smith)
3. INITIAL PA	TIENT ASSESSMENT	T: Comple	te this sect	ion for each patient as	s applicable (start v	vith the most s	severe patient).				
Number of par	tients:		Mai	le / Female	Age:		Weight:			Conscious? YES	
						luitial	Vital Simo			Breatning? Lifes Li	NO = RED / PRIORITY I!
						iniuai	Vital Signs	MEDICAT	IONS	AVPU (menta	Il status/level of conscious)
TIME	BP	PL	JLSE	RESP.	PUPILS	SKIN COL	OR & TEMP	ADMINIST			ıl   <u>P</u> ainful   <u>Un</u> responsive)
Treatment:											

Nevada On Call BLM Medical Director: 775-800-6134



4. TRANSPORT PL	AN:									
Evacuation Location	Evacuation Location (If different): (Descriptive Location (drop point,									
intersection, etc.) or La	intersection, etc.) or Lat./Long.)									
Patient's ETA to Eva	Patient's ETA to Evacuation Location:									
Helispot / Extrication	Site Size & Ha	azards:								
5. ADDITIONAL RE	ESOURCES / EG	QUIPMENT NEEDS:								
☐ Paramed	dic/EMT(s)					Crew(	s)			
☐ Immobili	zation Devices					AED's				
☐ Oxygen						☐ Traun	na Bag			
☐ IV/Fluid(	s)					☐ Splints	\$			
☐ Rope R	escue					☐ Whee	led Litter			
□ наzма-	г					☐ Extrica	tion			
Other:										
6. COMMUNICATIO	ONS: Identify St	ate Air/Ground EMS F	requencies and Hos	pital Contacts as ap	plicable					
Function		Channel		Recei			Tone/		Transmit	Tone/
		Name/#		(RX)			NAC*		(TX)	NAC
Command										
Air-to-Ground										
Tactical										
7. CONTINGENCY:		s: If primary options fa inking ahead	il, what actions can	beimplemented in	conjunction with pr	rimary evac	uation method?			
8. ADDITIONAL IN	FORMATION: U	Jpdates/Changes. etc								
REMEMBER: Confi	REMEMBER: Confirm ETA's of resources ordered. Act according to your level of training. Be Alert, Keep Calm. Think Clearly. Act Dec is vely									
Translation of the state of the	NEMERICAL COMMINICATION OF COORDINATION AND ACCOUNTING OF CONTROL									
Vital Signs										
							MEDICATI	ONS	AVPU (mental status/level of	conscious)
TIME	BP	PULSE	RESP.	PUPILS	SKIN COLOR	& TEMP	ADMINISTE		( <u>A</u> LERT   <u>V</u> ERBAL   <u>P</u> AINFUL   <u>U</u>	

	Vital Signs									
TIME	BP	PULSE	RESP.	PUPILS	SKIN COLOR & TEMP	MEDICATIONS ADMINISTERED	AVPU (mental status/level of conscious) (ALERT   VERBAL   PAINFUL   UNRESPONSIVE)			

Nevada On Call BLM Medical Director: 775-800-6134



Definitive Care Transport Details									
Immediate Transport Need?		Transport Method:							
			AIR:	:		G	round:		
☐ YES ☐ NO		Ιп	ROTOR WING	☐ FIXED WING		☐ AMBULANCE	□ GOVT	□ POV	
Transporting Agency Name:			Hospital Name			Hospital Location:			
Transporting Agency Nume.			Trospitar Humo	*		mospital Location.			
Time Departed:	Patient's Sup	ervisor:				Patient's Supervisor	's Phone:		
				Incident Log					

Nevada On Call BLM Medical Director: 775-800-6134



## **Medical Transport Resources**

ROTOR WING (see map): 150r	ROTOR WING (see map): 150mi. response area based on one fuel cycle. If injury location is outside of response area helicopter will have to refuel en-route									
Use mutual aid VMED / NEVCORD frequencies for communications with air-ambulance resources										
VMED 28 / NEVCORD 1 (primary):		155.3400 (VHF simplex)								
VMED 29 / NEVCORD 2 (secondary)	:	155.3475 (VHF simplex)	155.3475 (VHF simplex)							
Name	Location		Dispatch #	Max Patients	Capabilities					
Mercy Air	Henderson, Pahrump, N	∕lesquite, NV	800-222-3456	2	Night Flight					
Intermountain Lifeflight	Salt Lake City, St. Georg	ge, UT	801-321-1234	1	Night Flight					
Las Vegas Metro	North Las Vegas, NV		702-828-3567 or 3552	Extraction/SAR Only	SAR, Hoist, Night Flight					
*Military	NAS Fallon, NV & Nellis	AFB Las Vegas, NV	800-851-3051	Varies	Hoist & Night Flight					

<sup>\*</sup> Military does not require pre-approval, call direct.

FIXED WING: Larger response area, fuel is not normally a factor. Consider ordering with a rotor wing if more than 1 patient								
Name Location Dispatch # Max Patients Aircraft								
Life Guard Int.	Las Vegas & Tonopah, NV	888-359-6428	2	King Air C90, B100, B200 & LearJet 35A				
MedX AirOne	Ely, NV	844-771-4955	2	Pilatus PC-12 NG				

GROUND TRANSPORT:										
Name	Location	Contact #	No. of Units	Life Support Rating						
Clark County Dispatch	Multiple locations	702-229-0291	Multiple	Advanced						
Nye County	Multiple locations	775-784-1626	Multiple	Advanced						
Esmeralda County	Multiple Locations	775-485-6370	Multiple	Intermediate						
Lincoln County	Multiple locations	775-962-8080	Multiple	Intermediate						

AIRPORTS (see map):										
Airport	Des.	Lat/Lon	Contact #	Elev.	Runway	Surface	Fuel			
Beatty	BTY	36° 51' 40"N, 116° 47' 13"W	775-751-6855	3120	5615 x 60 ft.	Asphalt	No Fuel			
Boulder City	BVU	35° 56' 51"N, 114° 51' 40"W	702-293-9405	2146	4803 x 75 ft.	Asphalt	100LL & Jet A			
Goldfield	0L4	37° 29' 09"N, 117° 11' 27"W	775-485-3406	4682	6100 x 80 ft.	Dirt	No Fuel			
McCarran International	LAS	36° 04' 59"N, 115° 09' 13"W	702-261-5605	2110	14512 x 150 ft.	Concrete	100LL & Jet A			
Mesquite	67L	36° 49' 60"N, 114° 03' 30"W	702-346-5295	1913	5121 x 75 ft.	Asphalt	100LL & Jet A			
North Las Vegas	VGT	36° 12' 36"N, 115° 11' 42"W	702-261-3800	2188	5005 x 75 ft.	Asphalt	100LL & Jet A			
Overton-Echo Bay	0L9	36° 18' 40"N, 114° 27' 50"W	702-293-8908	1509	3400 x 50 ft.	Asphalt	No Fuel			
Overton-Perkins	U08	36° 34' 05"N, 114° 26' 36"W	702-397-9617	1358	4811 x 75 ft.	Asphalt	100LL Only			
Sandy Valley	3L2	35° 47' 43"N, 115° 37' 38"W	702-723-5123	2575	3340 x 45 ft.	Asphalt	No Fuel			



#### **Medical Care Resources**

Definitive Car	Definitive Care (see map):								
Туре	Name	Address	Lat/Lon	Contact #					
Medical Trauma Burn	Univ. Med. Center/Lion's Burn Center	1800 Charleston Blvd. Las Vegas, NV	36° 09' 36"N, 115° 09' 59"W	702-383-2575					
= a	University Medical Center	1800 Charleston Blvd. Las Vegas, NV	36° 09' 36"N, 115° 09' 59"W	702-383-3969					
Medical Trauma	St. Rose Dominican, Siena Campus	3001 St. Rose Parkway Henderson, NV.	36° 02' 18"N, 114° 59 06"W	702-616-5600					
2 +	Sunrise Hospital & Med. Center	3186 South Maryland Parkway Las Vegas, NV	36° 07' 57"N, 115° 08' 07"W	702-731-8098					
	Advanced Medical Center	1501 E Calvada Blvd. Pahrump, NV	36° 11' 29"N, 115° 59' 14"W	775-727-5500					
	Boulder City Hospital	901 Adam Blvd. Boulder City, NV	35° 58' 04"N, 114° 50' 34"W	702-294-5751					
	Dixie Reg. Med. Center	1380 S Medical Center Dr. St. George, UT	37° 05' 52"N, 113° 33' 13"W	435-251-1059					
Medical	Henderson Hospital	1050 W. Galleria Dr. Henderson, NV 89011	36° 04' 22"N, 115° 01' 49"W	Main Line: 702-963- 7000 Nurses Station: 702-963-7100					
ž	Mesa View Reg. Hospital	1299 Bertha Howe Mesquite, NV	36° 48' 36"N, 114° 06' 57"W	702-346-2612					
	Mountain View Hospital	3100 N. Tenaya Way Las Vegas, NV	36° 12' 58"N, 115° 14' 56"W	702-255-5025					
	Summerlin Hospital	657 N. Town Center Dr. Las Vegas, NV	36° 10' 52"N, 115° 19' 02"W	702-233-7033					
	Valley Hospital	620 Shadow Lane Las Vegas, NV	36° 09' 47"N, 115° 09' 59"W	702-388-4506					
	Westen Arizona Reg. Med. Center	2735 Silver Cr. Rd. Bullhead City, AZ	35° 06' 39"N, 114° 33' 18"W	928-763-0245					
	American Association of Poison Control Centers	National	Several Locations	800-222-1222					
Poison Control	Nevada Poison Center	Nevada	Several Locations	800-446-6179					
a o	Utah Poison Control Center	Easten Nevada / Utah	Several Locations	801-587-0600					

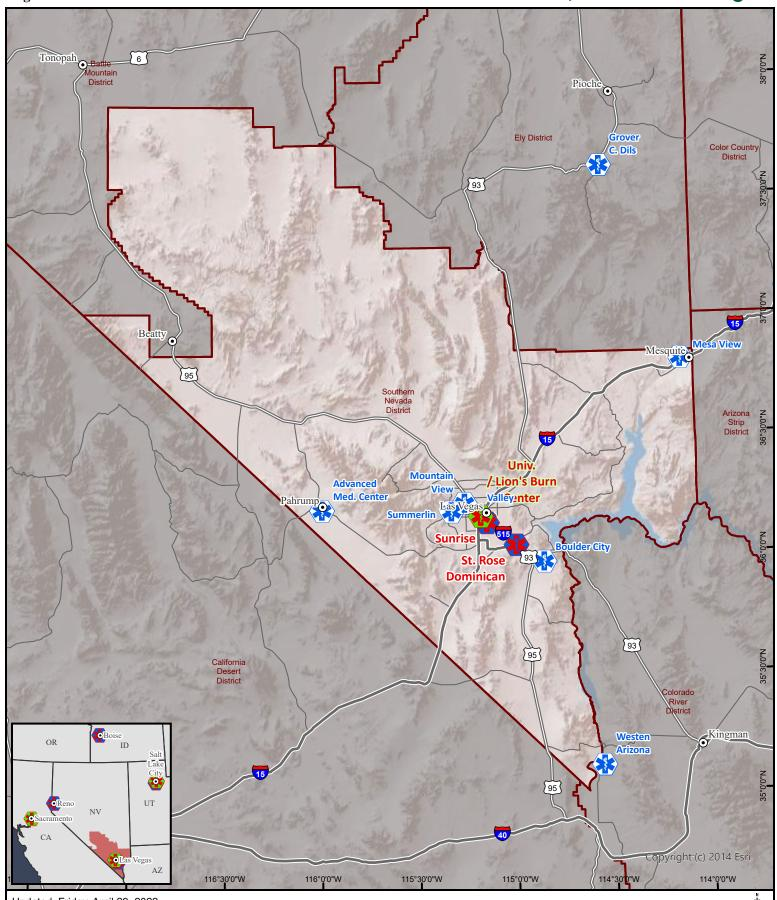
#### **Law Enforcement Resources**

NEVADA HIGHWAY PATROL: 775-687-5300								
Las Vegas (Southern Command) 702-486-4100								
Alamo	775-725-3325							
Beatty	775-553-9358							
Indian Springs	702-879-3025							
Jean	702-874-1284							
Laughlin	702-298-7455							
Моара	702-864-2323							
Pahrump	775-727-7090							

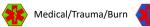
SHERIFF'S OFFICES		
Clark County Sheriff's Office	702-455-0000	
Lincoln County Sheriff's Office	775-962-8080	
Nye County Sheriff's Office	775-482-8101	
SEARCH & RESCUE		
Metro Search & Rescue – Las Vegas	702-828-3567 or 3552	
*Military Search & Rescue-Blackjack*	702-653-4707	
*Military Search and Rescue Langley*	800-851-3051	
*Requests can go direct through this number, no additional approval needed		

Regional Medical/Trauma/Burn Centers





Updated: Friday, April 29, 2022
No Warranty is made by the Bureau of Land
Management as to the accuracy, reliability,
or completeness of these data for individual
use or aggregate use with other data.

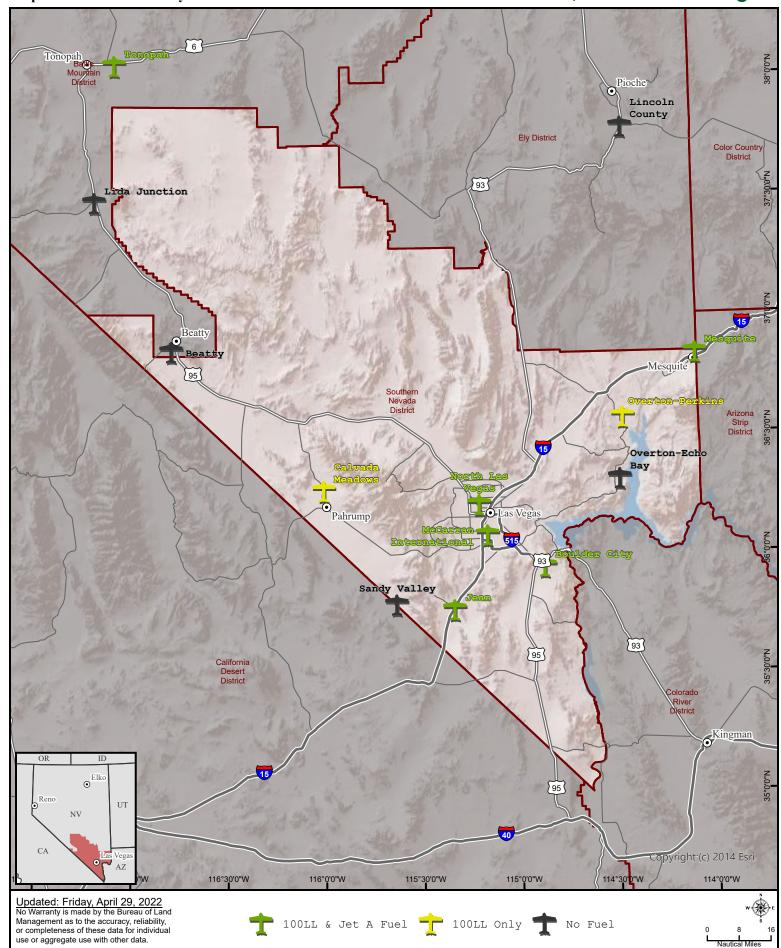






Airports & Fuel Availability





Rotorwing Coverage - 150mi Radius

